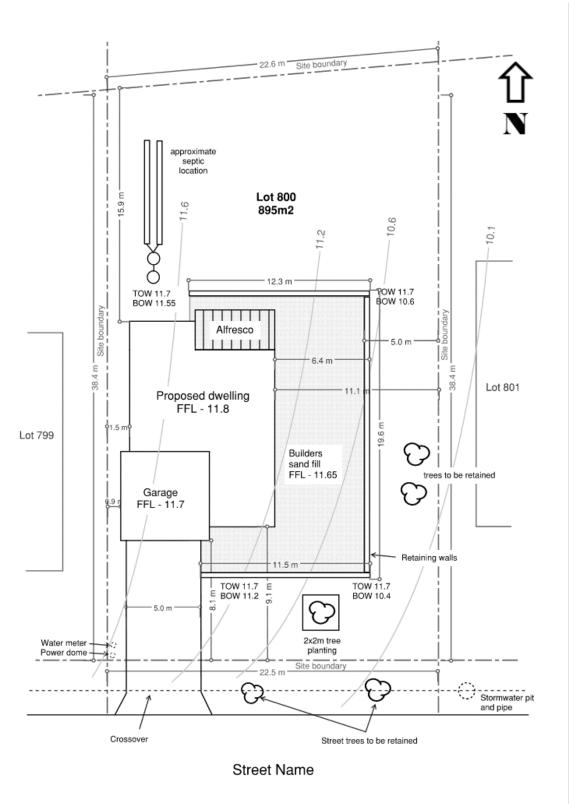


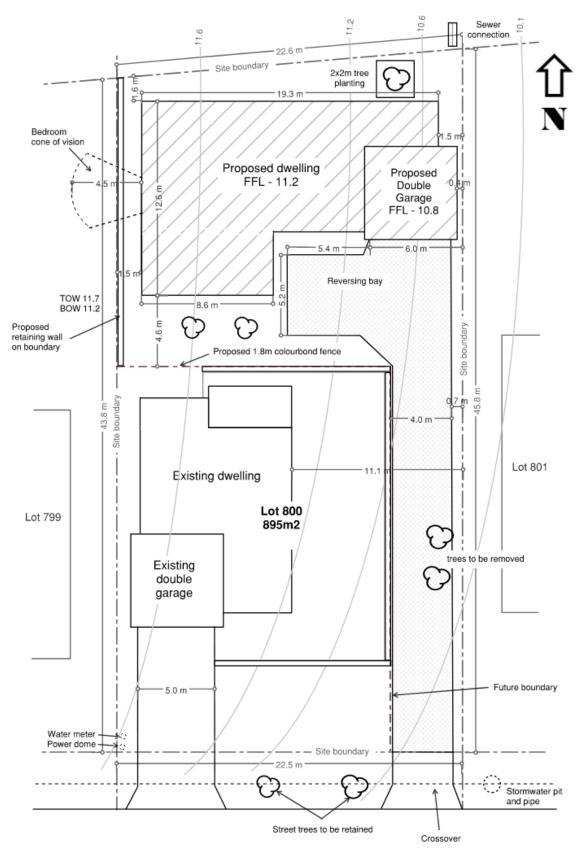
Development Approval – SITE PLAN & ELEVATION EXAMPLE RESIDENTIAL – single house



SITE PLAN - Lot # (#) Street, Suburb

Scale 1:200

RESIDENTIAL - grouped dwelling



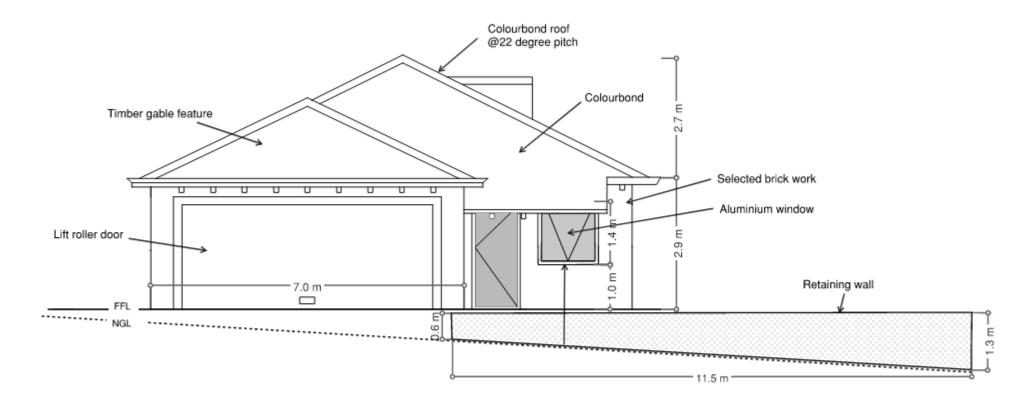
Street Name

SITE PLAN - Lot # (#) Street, Suburb

Scale 1:200



RESIDENTIAL – elevation



North Elevation - Lot # (#) Street, Suburb

Scale 1:200